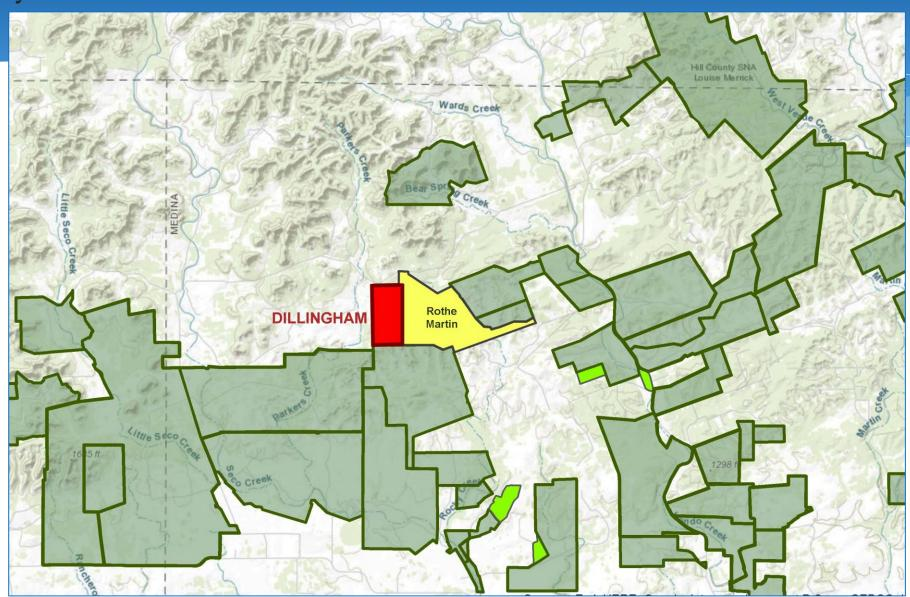
The Nature Conservancy

Dillingham Ranch Hampton Ranch Swain Ranch Pearce Ranch



Dillingham Ranch (687 Acres) Medina County





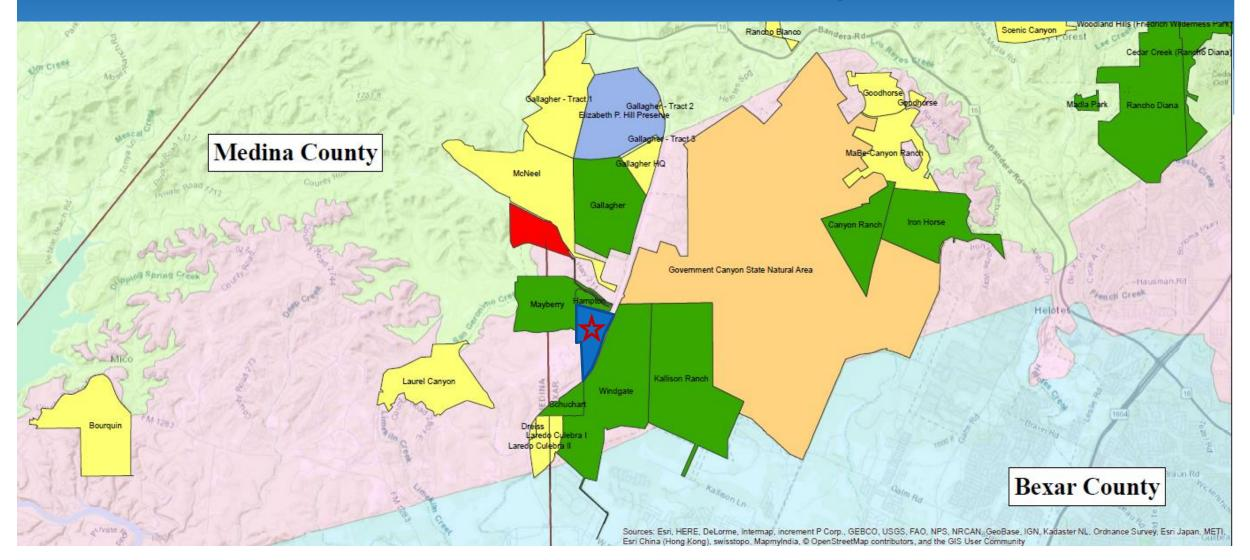
Dillingham Ranch (690 Acres) Medina County

- ➤ 687 acres (with adjacent 35 acre carveout) owned by Naylene Dillingham
- Adjacent to Domino Ranch
- Seco Creek watershed
- Top 60% in SET model
- ➤ GA reports high to very high water quantity and high water quality benefits
- Environmental reports and survey completed
- Requesting Final Approval





Highway 211/Hampton Property (~118 Acres) Bexar County





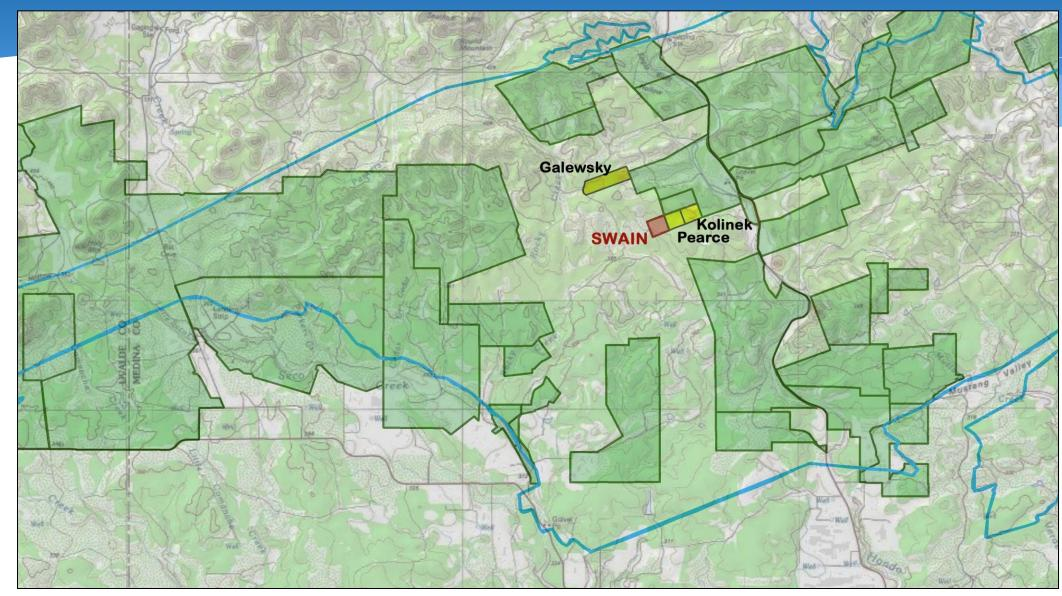
Highway 211/Hampton Property (~118 Acres) Bexar County

- ➤ 118 acres located in Recharge Zone
- ➤ 50% of SET Model
- Located across and adjacent to TPWD/Government Canyon State Natural Area properties acquired under Prop 3
- Owner seeking fee simple sale only; 8 acre carve out on southern edge of property
- TPWD will commit funding match toward acquisition
- Appraisal completed; Geological Assessment reports high water quality and high water quantity benefits
- Requesting Stage 2 consideration





Swain (57.469 Acres) Medina County





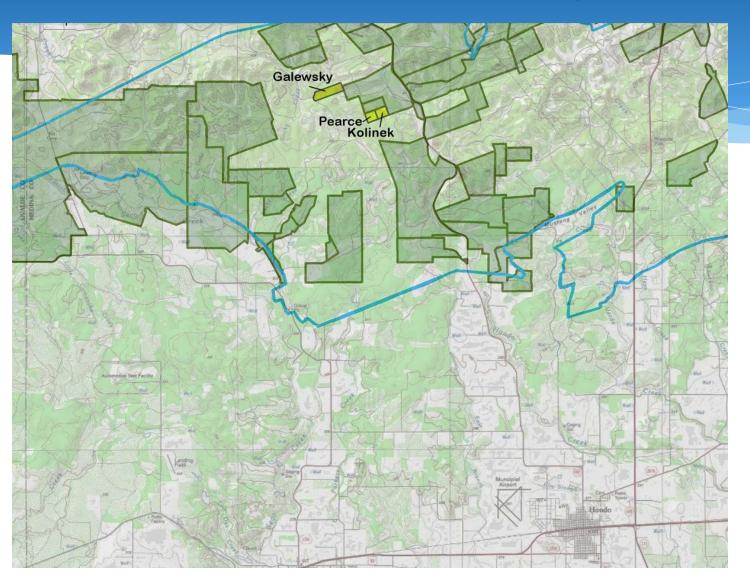
Swain (57.469 Acres) Medina County

- > 57 acres located in Recharge Zone
- ➤ Top 30% of SET Model
- Located adjacent to Pearce Ranch
- Appraisal completed; Geological Assessment reports high water quantity and very high water quality benefits
- Requesting Stage 2 consideration





Pearce Ranch (56.926 Acres) Medina County





Pearce Ranch (56.926 Acres) Medina County

- ➤ One of several parcels adjoining Jagge-Foley Ranch east of Domino Ranch
- ➤ EAA Geological Assessment reports high water quality and quantity benefits
- ➤ Surveys and Environmental reports completed
- ➤ Seeking 1% maximum increased impervious cover limit
- ➤ Requesting Final Approval



